



# Perspectives of historical waterways in times of structural changes

The project "Timber Rafting Ditch Elsterflossgraben" as a possible example for succesful revitalisitation and sustanaible use

### Dr. Frank Thiel

President of the International Association of Timber-Raftsmen (IATR) 1st Chairman of the association "Förderverein Elsterfloßgraben e.V"






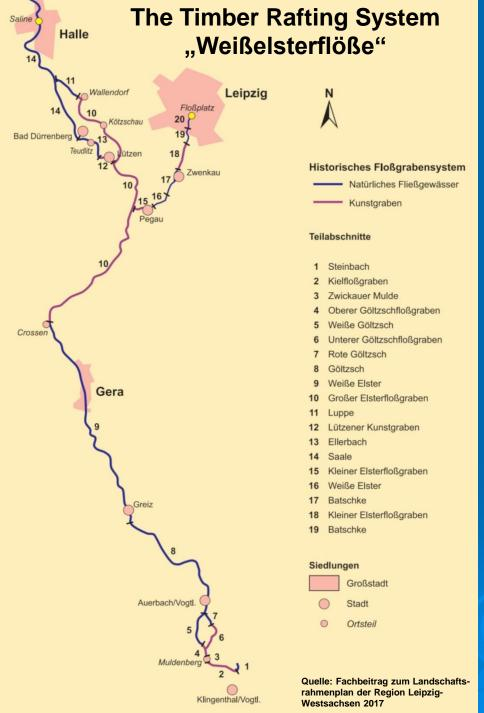


- 1. The development of the "Weißelsterflöße" as the energy pipeline for the region
- 2. A short inspection of the Great and Small "Elsterfloßgraben" in the present
- 3. "Revitalisation and Sustainable Use" a volunteering and professenional project in the Structural Change of our Lignite Region

WORLD CANALS CONFERENCE









### Main construction period: 1575-1610

Period of use: 1580-1864

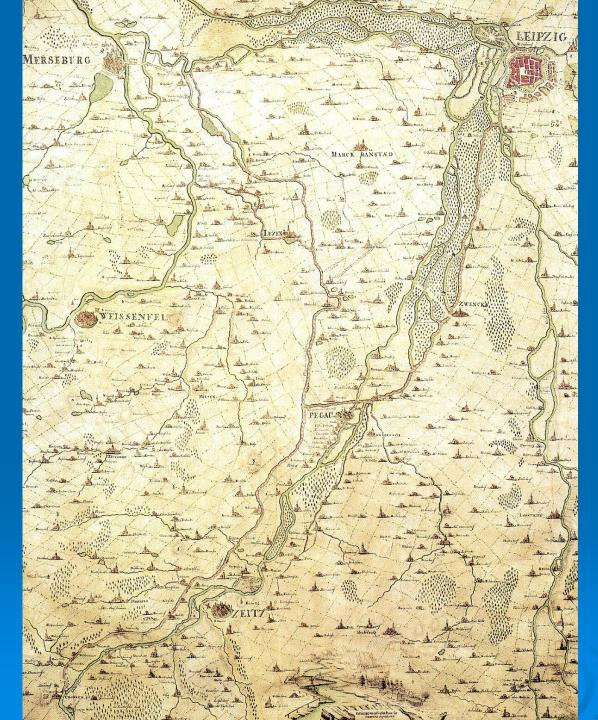
More than 200 km long

Supply of the cities of Halle and Leipzig as well as neighbouring communities with firewood and construction timber by log floating

world canals conference

2022

LEIPZIG



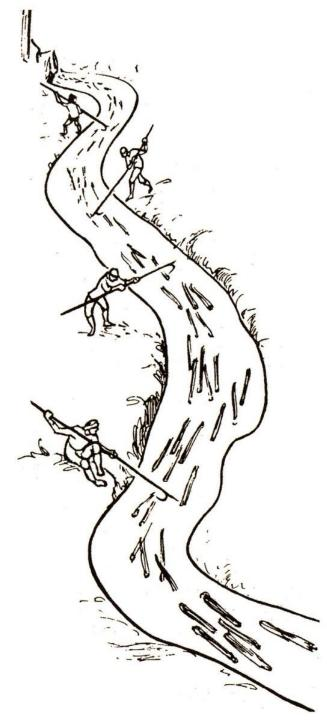
The so-called "Weißelster-Flöße" was the most important energy pipeline of the past, not only in our region, also at our continent.

The system connected the river "Weiße Elster" with six watercourses. In addition, there were two artificial ditch systems, incl. in Muldenberg (Vogtland) and the "Großer and Kleiner Elsterfloßgraben".

Until 1864, millions of logs were transported there as firewood to Halle/Saale and Leipzig.

Historical map of the "Elsterfloßgraben" from 1748 (Wikipedia)





## Log timber rafting in the region

Fire wood: logs of 1, 2 or 3 m length

**High manual effort** 



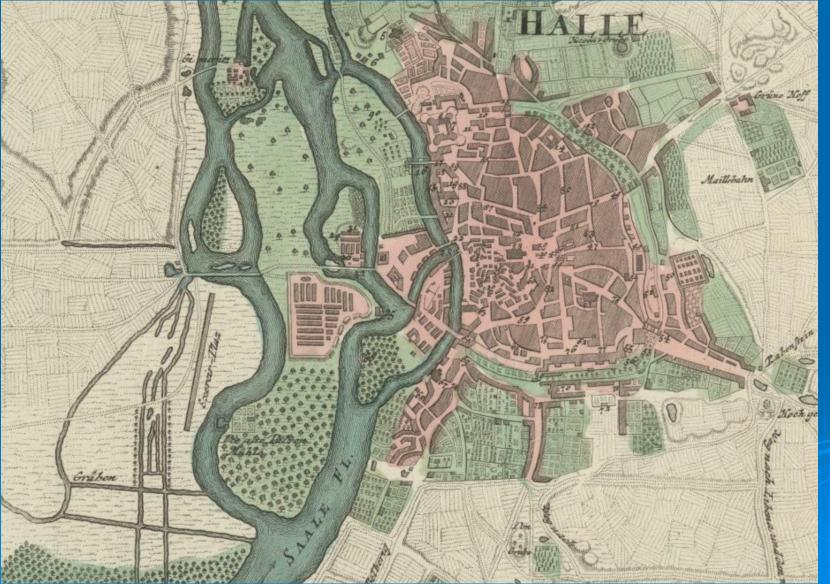
Brennholztrift auf der Weißen Elster bei Crossen ca. 1860



Die Holtz Flöße zu Waldheim um 1800

#### End point 1 of the "Weißelsterflöße": Log Yard of Halle (Holzplatz Halle) in 1715





The first contract for firewood between Electoral Saxony and the city of Halle was concluded on 17.12.1582.


The "large" contracts were agreed for a term of 15 years each until 1778, for the delivery of wood from Thuringian and Vogtland forests.



### Supply of wood to the salt works around Halle (export) – Supply of salt to Electoral Saxony (import)




**LEIPZIG** 



The first contract for firewood between Electoral Saxony and the city of Halle was concluded on 17.12.1582.

The "large" contracts were agreed for a term of 15 years each until 1778, for the delivery of wood from Thuringian and Vogtland forests.





Leipzig – Painting from Adolph Eltzner

ca. 1850

Log Yard, Bavarian Railway Station Castle "Pleißenburg"



End point 2 of the "Weißelsterflöße": Log Yard of Leipzig (Leipziger Floßplatz)

### End point 2 of the "Weißelsterflöße": Log Yard of Leipzig (Leipziger Floßplatz)





Der Leipziger Floßplatz 1864, Vogelschau von Adolph Eltzner, Stadtgeschichtliches Museum Leipzig



### The End of the Firewood Transport in 1864



With the increasing use of lignite as fuel and the development of the railway system, timber rafting became less important.

In the following decades the ditch system was used as a driving force for mills and for irrigation. The craftsmanship of timber rafting was forgotten.

With opening of new open-cast mines, important parts were destroyed in the 60s and 70s of the 20th century.

However, a lack of financial resources led to a neglect of the necessary maintenance measures, resulting leaks and the water stream must be stopped.

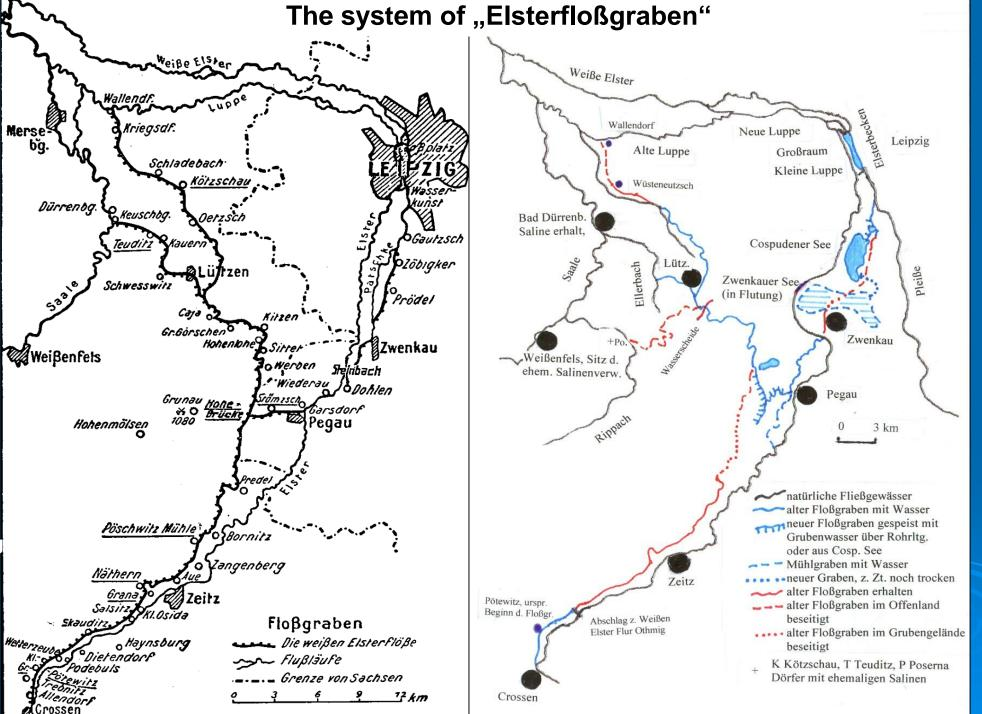
world canals conference

2022

LEIPZIG

Historical book from 1924

Sächsische Wanderbücher "Rund um Leipzig





Actual
Painting
from
Max Linke

WORLD CANALS
CONFERENCE

2922 LEIPZIG

### Inspection of the Great "Elsterfloßgraben"





The first kilometers - The dam and the old raftsmen house in Crossen (Thuringia) and technical facilities near Pötewitz (Saxony-Anhalt)

### 2022


### Inspection of the Great "Elsterfloßgraben"



### A Watercourse without Water- the "Green" Technical Monument



The "Elsterfloßgraben" is classified as a supraregional technical monument of surveying, water management, hydraulic engineering and transportation.

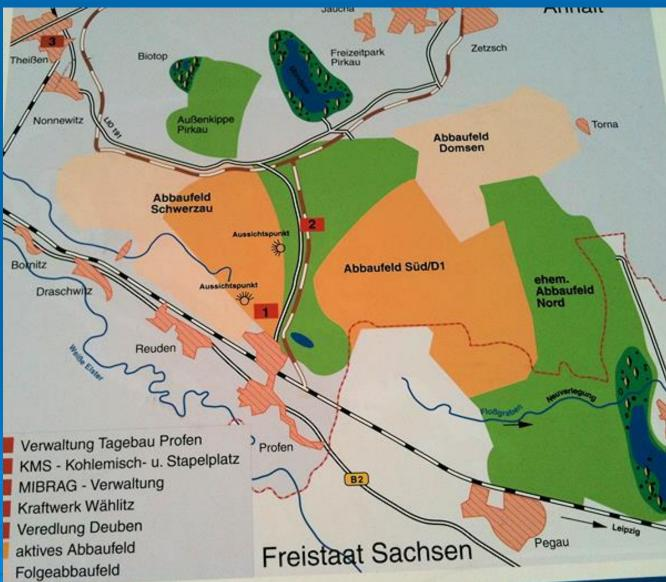


Zeitz: oldest bridge in Saxony-Anhalt (1696)




## Interrupted course through Profen/Schwerzau opencast mine





#### Inspection of the Great "Elsterfloßgraben"





The open mine owner will stop this inflow in 2030 in order to flood the new lake "Schwerzau".

And the monument and biotop will be destroyed the next 40 km (and the previous 25 km also).

Responsible?
The owners of the "Elsterfloßgraben":

Federal states Saxony and Saxony-Anhalt because idleness!

New spring near Elstertrebnitz (Saxony) - setting the course for the future of the whole system.



### Inspection of the Great "Elsterfloßgraben"



## Temporary end point in Saxony-Anhalt The reservoir near Schladebach (after 75 km)








### Inspection of the Small "Elsterfloßgraben"



### Part of Leipzig's tourist water network



### Inspection of the Small "Elsterfloßgraben"









### Inspection of the Small "Elsterfloßgraben"



The former Log Yard from Leipzig- Future memorial site for log rafting?







Every free-flowing body of water is of great importance in the present and future under the conditions of sustainable climate protection.

Water in a cultural and industrial landscape is also a connecting element, not only between places but also between people.

**LEIPZIG** 

## "Elsterfloßgraben" = Monument Route + Conservation Path + Recreation Trail



Timber rafting is nominated by Germany, the Czech Republic, Austria, Latvia, Poland and Spain to UNESCO as "Intangible Cultural Heritage of Humanity"



A biotope or eco-service provider that has existed for 435 years must not disappear!

Maintain / develop habitat for protected flora and fauna of the region!

- Improve the quality of life by living near the water,
- Establish a network of tourist attractions in the region,
- Connecting cycling and hiking routes in the region via the timber rafting trail
- Experience and feel the fascination of "water",
- Sensing the water as a source of energy







"Flößerplatz/Holzplatz" (Denkmalort mit Flößstrecke)




"Flößers Planschplatz" (Wasserspielplatz für Kinder)



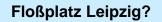
Übergang)













Cultural Organization . Heritage

"Actors-Places Timber rafting".

**Unique selling point** in the Middle **German region!** 

IGEK VG Droyßiger- Zeitzer Forst

**ILEK Crossen** 

Floßplatz Schkauditz Floßplatz Crossen Crossen •

Dorfmuseum Großgörschen Schlossmuseum Lützen

Luppe

Lützen

ZEITZ 2035

Merseburg •

Bad Dürrenberg

Floßplatz Zeitz?

**Neuhaus Salsitz?** 

**Borlach-Museum** 

Floßplatz Bad Dürrenberg

Poserna -Zwenkau Floßplatz Pegau-Lützen?

Tagebau

Legende

Profen

Floßplatz Mühle Kötzschau

Floßplatz Nempitz

Seegeler Heil- und Wunderbrunnen?

Pegau

**Heimatstube Aue-Aylsdorf** 

Quelle: Buch "Der Elsterfloßgraben"

Grafik: MZ Satz GmbH

Elsterfloßgraben

nicht mehr vorhandene

Floßgrabenabschnitte neu entstandene

Floßgrabenabschnitte

Stadtmuseum Pegau?

Leipzig

Legend:

Green Yellow existing museums planed places

Lightblue possible places in the future









- All these tasks cannot be accomplished by volunteer work alone. After all, round about 30 million Euros must be invested in this project over the next 20 years. A large part of this will be invested in the restoration of a continuous watercourse "Healing the damaged wounds" of mining.
- However, projects for tourist usage must also be developed, as well as projects for monument protection, nature conservation and education. Modern communication channels are to link the various adventure sites along the "Elsterfloßgraben", also with hotspots for modern information technologies such as augmented reality.
- The main part here is volunteer work, the engagement of inhabitants and actors.

world canals conference

2022


LEIPZIG


### Which message for the future would be suitable for the presentation of the "Elsterfloßgraben" at the "World Canals Conference" 2022 in Leipzig?



"The energy carriers of the past, wood and coal, were given permanent monuments in the region. In this way, the art of engineering and human manpower in the winning, transport and converting of both renewable and fossil fuels found their merited recognition and can be passed on to future generations in an emphatic way. And the kilometre-long ecological interconnected system of the timber rafting ditch "Elsterfloßgraben" offers the image of a living oasis for flora and fauna at any time of the year, where people find their place of recreation and discovery in a very special manner."

N.N to the 450th anniversary of "Elsterfloßgraben" in 2037 (©)









### Thank you for your attention

and the saying of the log rafters of our region with you on your way:

"Imm'r ä weng Wosser unner'm Scheit!" ("Always some water under the timber raft of your life!")

